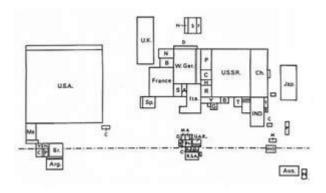
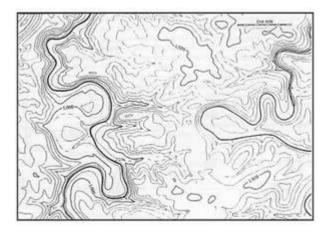
## 1996 iGeo – The Hague, The Netherlands Multimedia Test - Questions

Examples of the questions

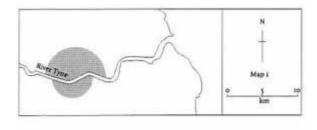
## **Theme Maps**

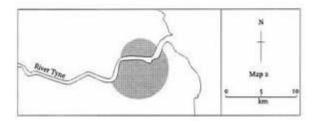


- 1. What is shown in this diagram? (analysing diagarms)
- a. Gross national product
- b. Oil production
- c. Agricultural production
- d. Number of inhabitants



- 2. Which is the best characterisation of this landscape? (analysing maps)
- a. Plain
- b. Table land
- c. Low mountains
- d. High mountains



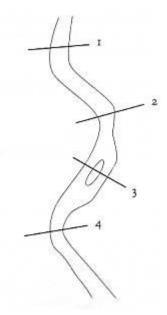


3. Newcastle is at the lowest bridging point on the Thyne, and stands on its northern bank. The city covers a roughly semi-circular area extending for four kilometres in all directions. Across the river lies Newcastle's twin - Gateshead - covering about half the area of Newcastle.

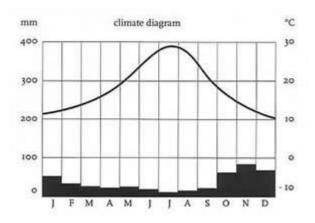
Which map fits the description in the text? (analysing maps)

- a. Map 1
- b. Map 2
- c. Both maps
- d. Neither of the two maps

## **Theme Water**

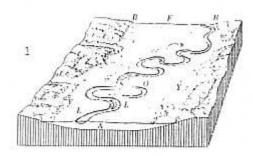


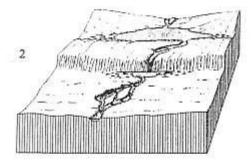
- 1. At which point can the river be most easily crossed? (analysing maps)
- a. At 1
- b. At 2
- c. At 3 d. At 4
- a. At 4

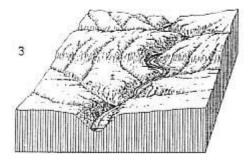


- 2. Which town does the climate diagram refer to? (analysing maps)
- a. Los Angeles b. Shanghai c. Cape Town

- d. Buenos Aires







3. Which are the consecutive stages that a river goes through? (analysing maps) a. 1,2,3 b. 1,3,2  $\,$ 

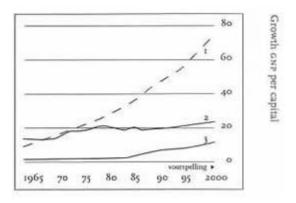
c. 3,2,1 d. 2,3,1

## **Theme Regional geography**



The rock of Gibraltar

- 1. In which direction is the ship sailing? (analysing pictures)
- a. Red Sea
- b. Persian Gulf
- c. Mediterranean
- d. Atlantic Ocean



- 2. Which of the legends of the diagram is correct? (analysing diagrams)
- a. 1 NIC, 2 Debt owing countries, 3 Africa b. 1 NIC, 2 Africa, 3 Debt owing countries

- c. 1 Debt owing countries, 2 NIC, 3 Africa d. 1 Africa, 2 Debt owing countries, 3 NIC



- 3. Which country is shown in the pictures? (analysing pictures)a. Ukraineb. Kyrgyzstanc. Canadad. Pakistan